

LEAVING CERTIFICATE EXAMINATION, 2006

GEOGRAPHY – HIGHER LEVEL

MONDAY, 12 JUNE - AFTERNOON, 1.30 TO 4.20

For the Examiner's Use Only

PART ONE	Mark
Short Questions	
Accumulated Mark	
Disallowed Marks	
Nett mark	

N.B. Remember to return this paper with your answer-book. Otherwise, marks will be lost

PART ONE - SHORT-ANSWER QUESTIONS - 80 MARKS

Attempt **TEN** questions

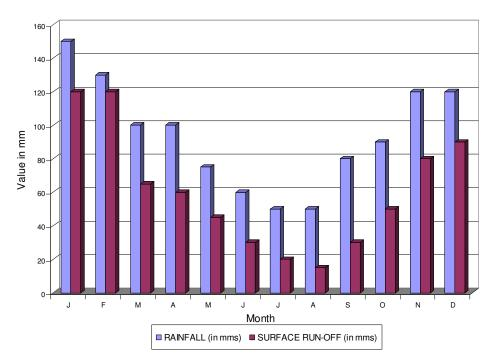
All Questions carry equal marks

THESE QUESTIONS TO BE ANSWERED IN THE SPACES PROVIDED

1 Rainfall and Run-off

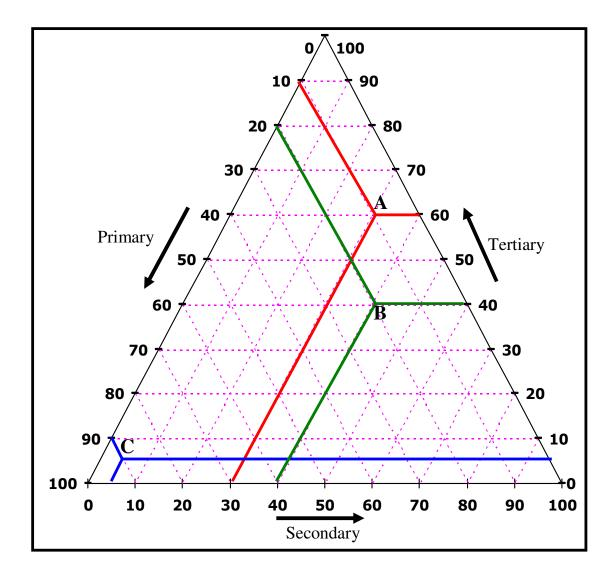
The table and graph below give information on rainfall and runoff, gathered over a twelvemonth period.

MONTH	J	F	М	Α	М	J	J	Α	S	0	Ν	D
RAINFALL (in mms)	150	130	100	100	75	60	50	50	80	90	120	120
SURFACE RUN-OFF (in mms)	120	120	65	60	45	30	20	15	30	50	80	90



Answer the questions below in the spaces provided:

		[8]
(c)	the soil was very wet	
(b)	evaporation was low	
(a)	the ground was very dry	
Select the most likely expl rainfall in that month.	anation for run-off being almost equal to	
Name the month when rain	nfall and surface run-off were closest.	
year		
Calculate the average mon	thly rainfall for the last three months of the	
In how many months did r	ainfall exceed 80mm?	



Examine the triangular graph which shows the employment structure in three countries, A, B and C. Complete the table below.

Employment structure	Country
Primary 20%, Secondary 40%, Tertiary 40%	
Primary 90%, Secondary 5%, Tertiary 5%	
Primary 10%, Secondary 30%, Tertiary 60%	
Which country would appear to have the most developed economy?	

3 Earthquakes

Examine the map of the Pakistan-India border region and answer the questions that follow.

A 7.6 magnitude earthquake on October homeless in the Himalayan regions of Pa Afghanistan		illions	A CONTRACT	
Balako Muzaffarab Islamabad Pakistan	d Uri Srinag	Kashmir Line of control ar Indian-controlled Kashmir	- nao oreat	China china recount: (URCOUS)

(i) The point on the earth's surface directly above the focus of the earthquake – shown at A – is called the:

.....

(ii) Smaller shocks followed the main earthquake. These later shocks are called:

.....

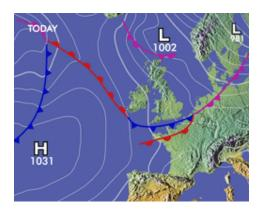
(iii) Which of these cities is likely to have suffered the greatest damage: Uri, Balakot or Islamabad?

.....

(iv) To what scale does the term "7.6 magnitude earthquake" refer?

.....

4 Weather Maps



Match each weather map symbol in Column A with its description in Column B.

Column A		Colu	mn B		
	A	Warm Front	1	A	
	В	Isobars	2	В	
	С	Anticyclone	3	С	
H 1031	D	Cold Front	4	D	

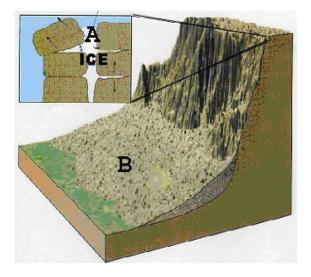
[8]

5 Landforms

Match **each** of the named landform groups in Column A with the description in Column B.

Column	A	Colum	n B		
Delta, Moraine	A	Structural Landf	forms 1	Α	
Corrie, Gorge	B	Weathering Landforms		В	
Rift Valley, Fold mountains	C	Erosional Landf	Forms 3	С	
Scree, Clint	D	Depositional La	ndforms 4	D	

6. Weathering



Examine this diagram and write in the space provided the correct answer for each of the following:

Que	estion

Question	Answer
Identify the weathering agent that is active at A	
Is this agent an example of physical (mechanical) weathering or chemical weathering?	
Which of the following best describes temperatures at A:	
(i) always under freezing point $(0^{\circ}C)$	
(ii) varying above and under freezing point	
(iii) never under freezing point $(0^{\circ}C)$	
What name is given to the rock particles (B) that gather at the	
foot of the slope?	
	[8]

7 **Ordnance Survey map**

valley.

Examine the OS map of the Killarney region and write in the space provided the correct answer from the options given in **each** of the following statements.

i)	The antiquity found at grid reference V 878 909 is:
	Ogham Stone / Holy Well / Castle
)	The highest point on the extract (summit of Purple Mountain) is indicated by a:
	contour / spot height / triangulation pillar.
i)	The area of Lough Leane is approximately:
	36 sq km / 18 sq km / 9 sq km.
/)	The valley type occupied by the River Loe at V 87 86 is a:
	V-shaped valley / Rift Valley/ U-shaped

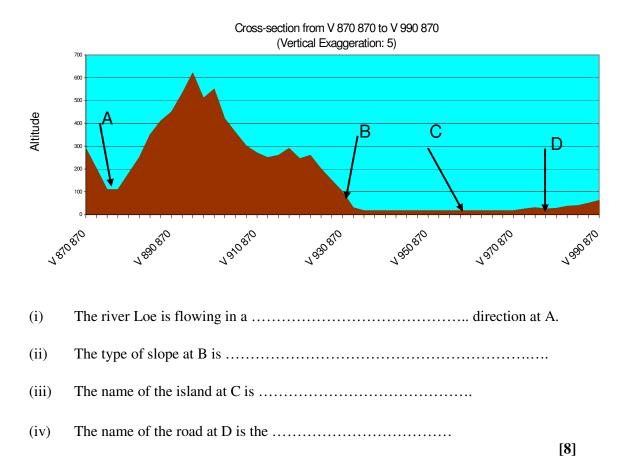
8 Regions

From your study of regional geography, identify an example of any **four** of the following types of region:

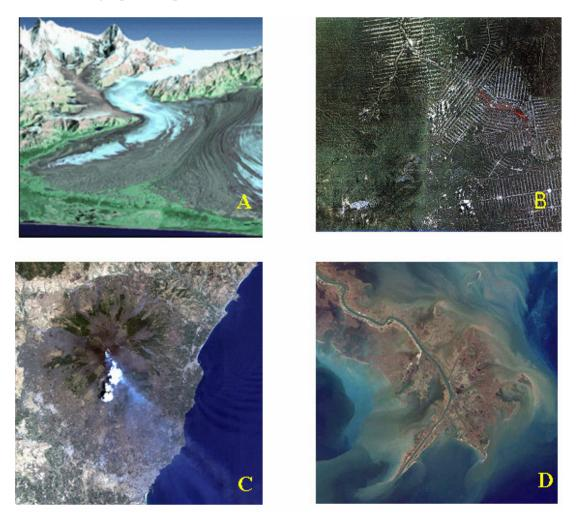
Climatic Region	
Administrative Region	
Cultural Region	
Socio-economic region	
Nodal/city/urban region	
	[8]

9 Cross-section (OS maps)

Examine the cross-section below, drawn (along Northing 87) from V 870 870 to V 990 870 on the Ordnance Survey extract that accompanies this paper. Answer the questions that follow.



10 Photograph Interpretation



Source: USGS

Insert the correct letter A to D in the boxes below, to identify the various images.

Volcano (Mt. Etna)	
Delta (Mississippi)	

Deforestation (Brazil)	
Glacier (Alaska)	

11 Aerial Photograph

Examine the aerial photograph that accompanies this paper.

(i) What type of aerial photograph is this? [Tick the correct box]:

Vertical

High Oblique

Low Oblique

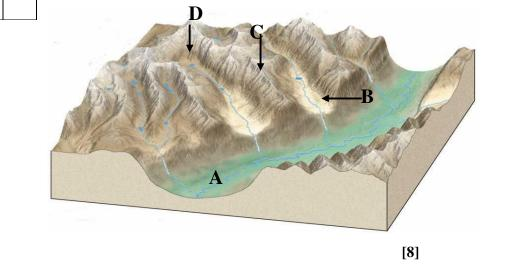
(ii) Two large churches with spires are to be seen in the photograph. Using the correct reference system, describe the location of **one** of them:

[8]

12 Glacial Landforms

Examine this diagram of a glaciated landscape. Match **each** of the following landforms with its correct letter in the diagram.

Hanging Valley	
Cirque / Corrie	
Glaciated Trough	
Arete	



PART TWO – STRUCTURED and ESSAY QUESTIONS – 320 MARKS

You must attempt **FOUR** questions, as follows:

- **Two** questions from **Section 1**
- One question from Section 2
- One question from Section 3

THESE QUESTIONS TO BE ANSWERED IN THE ANSWERBOOK

SECTION 1 - CORE

You **MUST** attempt **TWO** questions:

ONE from Patterns and Processes in the Physical Environment AND

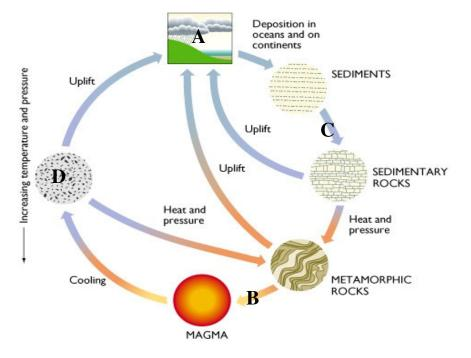
ONE from **Regional Geography**

PATTERNS AND PROCESSES IN THE PHYSICAL ENVIRONMENT

Attempt ONE question

Question 1

A. ROCK CYCLE:



In your answer-book, match **each** of the descriptions below with the correct label A to D in the diagram above:

- Igneous rock
- Burial and lithification
- Weathering and erosion
- Melting

[20m]

B LANDFORMS & ROCK TYPE

With reference to any **one** rock type, explain how it was formed **and** how it can produce a distinctive landscape.

[30m]

C HUMAN INTERACTION WITH ROCK CYCLE

Examine how humans interact with the rock cycle in the case of **one** of the following: mining, quarrying, oil/gas exploration, geothermal energy production.

A COASTAL LANDFORMS



In your answer-book, identify **each** of the landforms labelled A to D in the above diagram. [20m]

B LANDFORM DEVELOPMENT

With the aid of a labelled diagram, examine the processes that have led to the formation of any **one** Irish landform of your choice – **excluding** those shown in the above photograph. [30m]

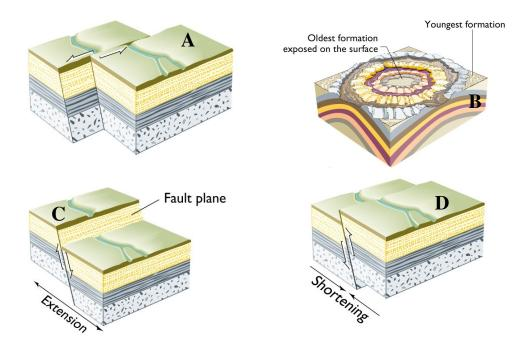
C HUMAN INTERACTION

Examine how human processes can have an impact on the operation of **one** of the following natural processes:

- Mass movement processes
- River processes
- ➢ Coastal processes.

A STRUCTURES OF DEFORMATION

The following diagrams show structures of deformation.



In your answer-book, match **each** of the structures below with the correct label A to D in the diagrams above:

- Normal fault
- Reverse or thrust fault
- Doming
- Transverse or tear fault

[20m]

B PLATE TECTONICS

Explain how a study of plate tectonics helps us understand the occurrence of earthquakes. [30m]

C VOLCANOES

Examine the processes that have led to the formation of any **two** volcanic landforms.

REGIONAL GEOGRAPHY

Attempt ONE question

Question 4

A EUROPEAN UNION UNEMPLOYMENT

Examine the table below, showing selected unemployment statistics for 2004.

COUNTRY	UNEMPLOYMENT RATE (% of adult population)
Austria	3.8%
Estonia	9.7%
France	9.5%
Latvia	14.6%
Poland	16.1%
Spain	10.5%

Using graph paper, draw a graph suitable to illustrate these data.

[20m]

B MANUFACTURING INDUSTRY

Examine some of the factors that have influenced the development of **one** economic activity in a non-Irish region that you have studied.

[30m]

C URBAN GROWTH

"The boundaries of city regions have expanded over time". Discuss this statement, with reference to **one** example you have studied. [30m]

A NON-IRISH EUROPEAN REGIONS

Examine the development of primary activities in **one** non-Irish European region of your choice. **[20m]**

B CONTINENTAL/SUBCONTINENTAL REGION

Describe how any **two** of the following have influenced human activities in a continental/sub-continental region that you have studied:

- ➢ Climate
- > Soil
- Relief
- Drainage

C CULTURE

"Culture is an important factor in defining some regions". Examine the above statement with reference to **any** region you have studied. [30m]

Question 6

A IRISH REGIONS

Draw an outline map of Ireland. Show and name the following on it:

- (i) Any **one** Irish region that you have studied
- (ii) Any **two** physical features in the region
- (iii) **One** urban centre in the region.

[20m]

[30m]

B EUROPEAN UNION EXPANSION

Examine the impact of European Union expansion on Ireland's economy **and/or** culture.

[30m]

C TERTIARY ACTIVITIES

Account for the development of tertiary activities in **one** non-Irish European region of your choice. [30m]

SECTION 2 - ELECTIVES

You MUST attempt ONE question

From EITHER

- Patterns and Processes in Economic Activities
 OR
- Patterns and Processes in the Human Environment

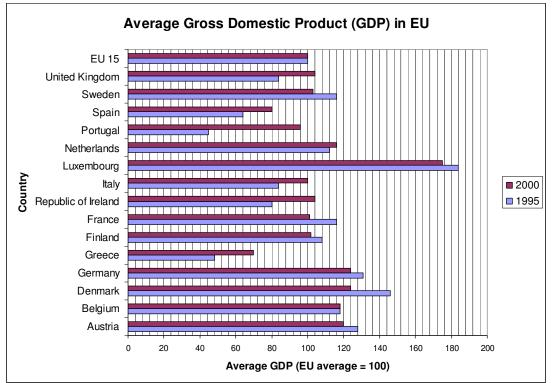
PATTERNS AND PROCESSES IN ECONOMIC ACTIVITIES

Attempt ONE question

Question 7

A GROSS DOMESTIC PRODUCT

Examine the table below, showing GDP in the European Union



Answer the following questions in your answer-book:

(i) Which country had the highest average GDP in both 1995 and 2000?

- (ii) Which country had an average GDP that did not change from 1995 to 2000?
- (iii) How many countries had an average GDP lower than the EU average in 2000?
- (iv) By how many points did Ireland increase its GDP between 1995 and 2000?

[20m]

B EUROPEAN UNION POLICIES

Examine how European Union policies have influenced the development of any **one** sector of the Irish economy. [30m]

C INDUSTRIAL LOCATION

Examine any **two** of the major factors that have influenced the location of a secondary economic activity that you have studied.

A ORDNANCE SURVEY MAP

Study the 1:50,000 Ordnance Survey extract that accompanies this paper. Identify **by grid reference** a suitable site for a major industry of your choice. Using map evidence to support your answer, explain **two** reasons why you chose this site. [20m]

B LOCAL AND GLOBAL INTERESTS

With reference to **one** example you have studied, examine how conflicts may develop between local and global interests where economic and environmental issues are concerned. [30m]

C DEVELOPING ECONOMIES

Examine the impact of colonialism **and/or** globalisation on a developing economy that you have studied.

[30m]

Question 9

A EMPLOYMENT STRUCTURE

Examine the table below, showing the percentage of people in employment in various economic sectors in Ireland (1984-2004).

	YEAR	
SECTOR	1984	2004
Primary	24%	6%
Secondary	31%	28%
Tertiary	45%	66%

Using graph-paper, draw a graph suitable to illustrate these data.

[20m]

B MULTI-NATIONAL COMPANIES

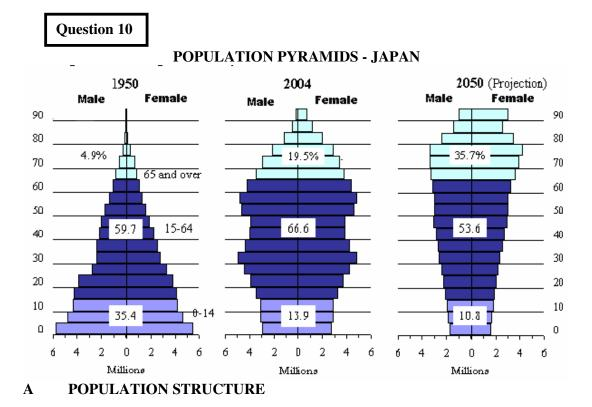
Examine the global nature of the operations of a Multi-national company (MNC) that you have studied. [30m]

C FOSSIL FUELS

Examine the economic **and** environmental impact of our world's continued reliance on fossil fuels. [30m]

PATTERNS AND PROCESSES IN THE HUMAN ENVIRONMENT

Attempt ONE question



Examine the population pyramids of Japan and answer the following questions in your answer-book:

- (i) What percentage of the population was in the 15-64 age group in 1950?
- (ii) Which age group (0-14 or 15-64 or 65 and over) will have shown the greatest increase between 1950 and 2050?
- (iii) What percentage of population was classified as dependant in 2004?
- (iv) Identify **one** socio-economic problem that might arise from the high percentage of "65 and over" population in 2050.

[20m]

B TRAFFIC CONGESTION

The growth of urban centres may lead to the development of problems. Examine any **two** of these problems, with reference to examples you have studied. [30m]

C URBAN DEVELOPMENT

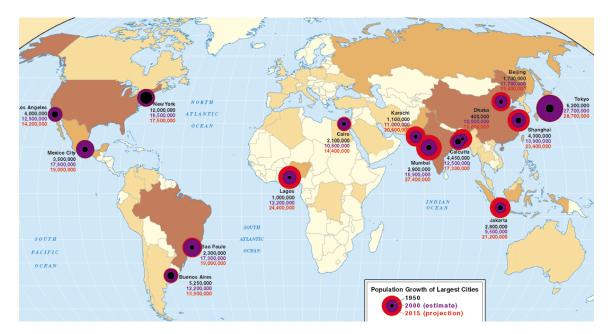
Study the 1:50,000 Ordnance Survey map extract that accompanies this paper. Using map evidence to support your answer, explain **three** reasons why Killarney developed at this location. [30m]

Question 11

A AERIAL PHOTOGRAPH

Examine the aerial photograph that accompanies this paper. Draw a sketch map **half the length and half the breadth** of the photograph. On it show and name any **three** different land-use zones within the town.

[20m]



B URBAN GROWTH

The rapid growth of cities in the developing world has led to social and economic problems. Examine any **two** such problems, referring to examples you have studied.

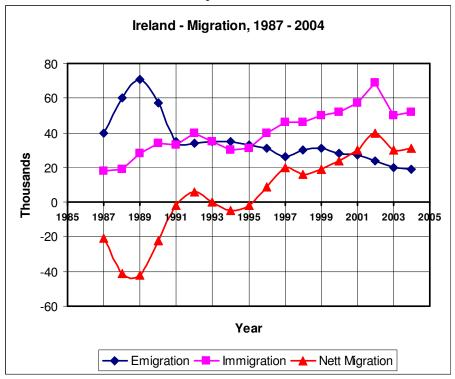
[30m]

C CHANGING LAND USE

Different activities compete for space in urban areas. As a result different land-use zones develop. Referring to examples you have studied, examine how these land-use zones change as urban centres grow. [30m]

A MIGRATION

Examine the table below and answer the questions that follow.



Answer the following questions in your answer-book:

- (i) In what year did the greatest number of people emigrate?
- (ii) List any two-year period when emigration showed an increase.
- (iii) In which year did the number of emigrants first equal the number of immigrants?
- (iv) State one factor, other than those listed in the diagram that would also cause change in the total population of Ireland. [20m]

B OVER-POPULATION

Examine **one** cause **and one** effect of over-population, with reference to an example(s) you have studied.

[30m]

C HISTORIC SETTLEMENT

"The area shown on the Ordnance Survey map extract that accompanies this paper indicates evidence of a wide variety of historic settlement."

Examine this statement using map evidence, with reference to any **three** aspects of settlement.

SECTION 3 - OPTIONS

Attempt **ONE** question

N.B. It is better to treat of <u>three</u> or <u>four</u> aspects of the theme in some detail, rather than to give a superficial treatment of a large number of points.

Global Interdependence

13. With reference to examples that you have studied, examine how natural resources can be exploited in a sustainable way. **[80m]**

14. Examine the impact of any **two** of the following global environmental issues:

- Deforestation
- Desertification
- ➢ Global warming

[80m]

15. "Aid to developing regions often fails to improve the lives of those for whom it is intended".Examine this statement, with reference to examples you have studied.

[80m]

Geoecology

16. Examine the factors that influence soil characteristics.[80m]

17. Examine the main characteristics of a biome that you have studied. [80m]

18. Assess the impact of human activity on a biome that you have studied. **[80m]**

19.	"Religion can be a divisive as well as a unifying force". Discuss, with reference to examples you have studied.	[80m]
20.	Examine the impact of colonialism and migration on racial patterns.	[80m]

21. "Cultural groups and national borders do not always coincide". Discuss. [80m]

The Atmosphere-Ocean Environment

22. "Climate change is a cause of global concern". Discuss.

[80m]

- 23. Examine the influence of climate on economic development, referring to examples you have studied. [80m]
- **24.** Describe and account for the development of patterns of circulation in **either** the atmosphere **or** the oceans.

[80m]

BLANK PAGE

Blank Page

Blank Page